Clyde Township

Community Recreation Plan 2022-26



DRAFT DOCUMENT 12-13-2021

Clyde Township Community Recreation Plan 2022-26

Plan Adopted ______, 2022

TOWNSHIP BOARD

Ernie Manoleas, Supervisor Jessica Compton, Treasurer Kathleen Turner, Clerk Bonnie Deshon, Trustee David Dortman, Trustee Franz Neruda, Trustee Douglas Voight, Trustee

PARKS & RECREATION COMMITTEE

Sherry Beiser-Walter, Chairperson Kay Wolfe, Secretary Sandra O'Neill, Member Karen Gerspach, Member Jessica Compton, Board Liaison

PLANNING COMMISSION

Michael McGriff, Chairperson
John Dennis, Co-Chairperson
Colleen Skrypkun, Secretary
Douglas Voight, Board Representative
Rodney Cowen, Building Inspector
Maurice Beauvais-ZBA Representative
Jeffery Kern, Member
Leigh Grimes, Member

PREPARED BY

Clyde Township Parks and Recreation Committee with the Assistance of PM Blough, Inc.

PM Blough, Inc. Grand Haven, Michigan (616) 402.2398

TABLE OF CONTENTS

INTRODUCATION	PAGE 1
COMMUNITY DESCRIPTION	PAGE 2
Recreation Plan Jurisdiction	Page 2
Population	Page 2
Community Background	Page3
Woodlands and Wildlife	Page 3
Zoning Districts	Page 3
ADMINISTRATIVE STRUCTURE	PAGE 5
General Law Township and Township Board	Page 5
Role of Advisory Planning Committee	Page 5
Department, Authority and Organization Chart	Page 5
Annual Budget	Page 6
Current Funding Sources	Page 7
Roles of Volunteers and Organizations	Page 7
Relationship with Clyde Township Community School District	Page 7
RECREATION INVENOTRY	PAGE 8
Description of Methods Used to Conduct Inventory	Page 8
Inventory of Township Parks and Recreation Facilities	Page 9
Township Hall Park	Page 10
Jake Simpson Wilderness Park	Page 11
Fire Fighters Park	Page 13
Bill Bearss Memorial Park	Page 15
ADA Accessibility Assessment of Existing Park Facilities	Page 17
ADA Accessibility Review	Page 19
Nearby Community Parks	Page21
St Clair County Parks	Page 23
State of Michigan Parks	Page 25
Nature Sanctuaries	Page 26
Community Special Events and Recreation Programs	Page 27
Status Report for All Grant Assisted Parks and Recreation Facilit	ies Page 28
DESCRIPTION OF THE PLANNING PROCESS	PAGE 29
DESCRIPTION OF THE PUBLIC INPUT PROCESS	PAGE 30
Park Tours, Inventory, and ADA Assessment	Page 30
Early Public Input / Electronic Survey	Page 30
30-Day Public Review Period	Page 30
Resolution for Adoption and Final Public Hearing	Page 30

GOALS & OBJECTIVES	Page 31
ACTION PROGRAM	PAGE 35
Land Acquisition	Page 35
Recreational Programming	Page 35
Facility Development	Page 35
Action Program Project List	Page 36
Project Descriptions	Page 37
SUPPORTING DOCUMENTATION	PAGE 39
Early Input Before Draft Plan is Written/Survey Results	
Notice of Draft Plan for 30 Day of Public Comment	
Notice of Plan Review Period and Final Public Hearing	
Minutes of Public Hearing	
Adoption of Plan	
Transmittal Letters	
MDNR Checklist Form	
Post-Completion Self Certification Reports	

INTRODUCTION

The Community Recreation Plan is developed to focus on recreational needs and how to address them over the next five years and beyond. The key focus of this document is for the years 2022-2026 and this document as adopted will replace the previous plan, *Clyde Township, Community Recreation Plan 2016-2021*.

This Recreation Plan was prepared by the Clyde Township Parks and Recreation Committee and has been adopted by the Clyde Township Board of Trustees. The Plan is intended to guide future Township parks and recreation services, facilities, and future development. In addition, the Plan is intended to form the basis for future applications for recreation grant funding from the Michigan Department of Natural Resources. The Recreation Plan should be viewed as one component of the Township's over-all long-range planning efforts.

In updating the plan, the existing plan was reviewed, and key pieces of information updated including the recreation inventory, Goals and Objectives and a new descriptive Action Program of future recreational projects were developed.

The plan was prepared by the Township with the assistance of recreation planning consultant, PM Blough, Inc. The preparation of this document included opportunities for public participation, an electronic survey and a month of public review time for the draft document, and a formal public hearing held by the Township Board.

COMMUNITY DESCRIPTION

The Community Description section of the plan describes the jurisdiction of the recreation plan and background information for the Clyde Township.

RECREATION PLAN JURISDICTION

This Community Recreation Plan is prepared solely for Clyde Township located in northeastern St. Clair County. The Township's neighbors include Grant and Burtchville Townships to the north, Kenockee Township to the west, Fort Gratiot and Port Huron Townships to the east, and Wales and Kimball Township to the south. A Regional Location map illustrating Clyde's location in southeast Michigan is provided below.



POPULATION

The US Census of Population reported there were 5,523 households in 2020, a decrease of 56 since the 2010 census. This represents a decrease of approximately 1.0% over the last decade. The Township population grew steadily from 1940 through 2000. The highest rate of growth occurred during the 1960s and 1970s, when the population increased 58% in the 1960s and 55% in the 1970s. Between the 2000 census and 2010 census, population growth began to level off.

SEMCOG projections do not estimate any growth through 2045 and even projects a slight decline in population. The 2020 census data confirms the trend of the long-term projections.

COMMUNITY BACKGROUND

The Township is named for the River Clyde in Scotland. In 1825, a Scotsman Robert Smart, with the backing of Detroit interests, built a mill on the Black River. Smart named the place "Clyde Mills", after the river in where he had lived as a boy. Clyde Township was organized in March 1836 and took its name from the settlement. The Township encompasses 36 square miles. The primary water system that courses through the township is the Black River. There are several smaller tributaries that eventually empty into the river in various locations.

WOODLANDS AND WILDLIFE RESOURCES

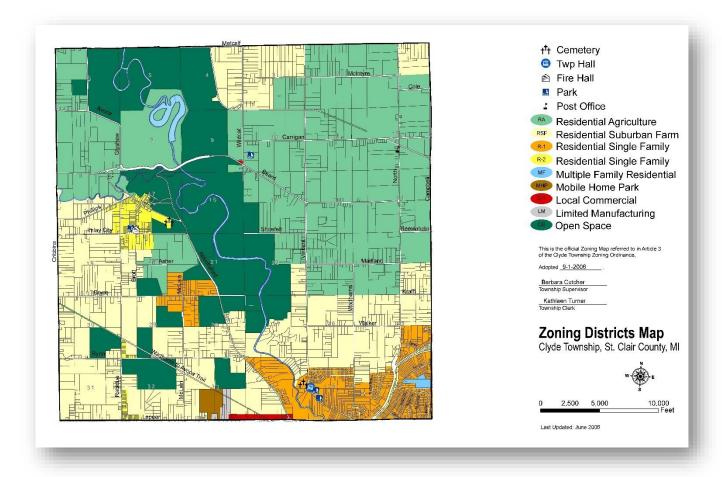
Clyde contains a significant number of woodlands and wetlands. Woodlands are concentrated near the Port Huron State Game Area which includes large, wooded areas on either side of the Black River. Wetlands are scattered throughout the Township although many are located along the Black River corridor. Most of the wetlands are categorized as forested wetlands. Providing access to these natural areas through the development of passive recreational activities, such as a trail system, will preserve these areas for future generations while assisting to meet the recreational needs of the community.

The Game Area serves as an important migratory stop over for many species of birds on their way to northern nesting grounds. It is also an important breeding area for at-risk species such as Cerulean and Golden-winged Warbler, Wood Thrush and possibly Bald Eagle. Several southern species normally not found in Michigan such as Hooded Warbler and Louisiana Water Thrush nest here. The woods are also home to game birds such as Ruffed Grouse and introduced Wild Turkey. Ring-necked Pheasant and Northern Bobwhite Quail can be found in surrounding fields as can the threatened Henslow's Sparrow.

ZONING DISTRICTS

Clyde Township's zoning ordinance includes 11 zoning classifications. There are seven residential zoning classifications, including one-family residential districts, two-family residential districts, a multiple-family residential district, and a mobile home park district. There are two retail or business districts. The remaining zoning districts include limited manufacturing and open space. A copy of the Zoning Map, adopted in 2006, is included.

CLYDE TOWNSHIP ZONING



ADMINISTRATIVE STRUCTURE

The Administrative Structure section of the plan provides background information regarding the structure and operation of the Township administration and parks.

GENERAL LAW TOWNSHIP AND TOWNSHIP BOARD

Clyde is a general law township with a Township Board overseeing daily operations and budget expenditures. The Township Board approves all grant applications and expenditures of funds for parks and recreation. Programs and activities are planned with a variety of community groups and County agencies. Maintenance and capital improvements are typically performed on a contractual basis, although there have been significant volunteer efforts in both areas.

ROLE OF ADVISORY COMMITTEE

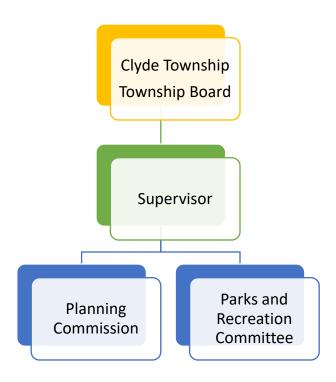
The Township's Parks and Recreation Committee is an advisory committee of volunteer community members and reports directly to the Township Board. The Parks and Recreation Committee meets monthly and are charged with managing the 5-year Community Recreation Plan and assists the Township in the administration of the parks. This coordination of efforts helps to provide the best facilities and opportunities for recreation for all its citizens and visitors to the area.

Clyde Township will endeavor to make its parks and recreation programs open and accessible to all its citizens. The Township maintains a policy of constructing its new facilities to meet current ADA Standards, and new repairs and improvements further accessibility within the parks to the greatest extent possible based on funding.

Clyde Township also provides support to programs of the Clyde Township Historical Society, such as the Old Time Hoedown Festival and Ox Roast, which are held at the historic township hall (built in 1879) located in Bill Bearss Memorial Park.

DEPARTMENT, AUTHORITY AND ORGANIZATIONAL CHART

The parks and recreation facilities are owned by the Township and maintenance and operation of the parks is completed by the Department of Public works. The Township does not have a park director or programming staff. Overall day to day administration of the parks is the responsibility of the Township Supervisor.



ANNUAL BUDGET

The primary funding for park operation and maintenance is through the General Fund of the Township. The budgeted annual expenses for parks in 2021-22 totaled \$10,000

The Township has received funding for recreational purposes from St. Clair County through disbursement from a County-wide recreation millage, which was first approved by county voters in 1994. The recreation millage has subsequently been approved by the voters several times. The disbursement is based on municipalities' population. The 2021 disbursement to Clyde Township was \$27,195

The Township also uses money from its General Fund for recreation programming and capital improvements. The 2021-2022 budget for Parks and Recreation is \$10,000. These funds included park maintenance, operating supplies, utilities, and small construction projects. As of December 2021, the Township had \$98,121.31 in its Recreation Fund. The annual cost of Parks and Recreation maintenance is approximately \$

Clyde Township has two full-time and one part time seasonal DPW employees who perform park maintenance. The Township also partners with volunteer organizations such as a local youth baseball travel league that has renovated and maintained the baseball fields at Bill Bearss Memorial Park.

CURRENT FUNDING SOURCES

Funding sources for parks operation, maintenance, programing, and capital improvements are provided via the annual St Clair County millage disbursement and the Township General Fund. Additional funds for capital improvements within the Township are also funded through grants when available.

ROLE OF VOLUNTEERS AND ORGANIZATIONS

The Parks and Recreation Committee is made up of eight volunteer community members who meet monthly and are responsible for managing the Community Recreation Plan. The Committee sets goals based on the Plan and assists the Township in achieving those goals. The Committee actively pursues recreational possibilities and projects throughout the Township and in cooperation with the City of Port Huron Parks and Recreation Department. It has a link on its website the City's Recreation Program website and Clyde Township residents pay only half of the cost for each program. The Township is invoiced by the City for the other half.

RELATIONSHIP WITH CLYDE COMMUNITY AREA SCHOOL DISTRICTS

Clyde Township is served by the Port Huron School District and the Yale School District. The nearest schools and their facilities located within the Township are listed below:

Recreational Facilities at School District Grounds

District	School	Facilities
Port Huron School District	Indian Woods Elementary School	Playground Equipment, Basketball Hoops,
Concor Biodioc	Kimball Elementary School	Playground Equipment, Basketball Hoops
	Michigamme Elementary School	2 Soccer Fields, Basketball Hoops, Playground Equipment
	Fort Gratiot Middle School	Baseball Field, Playground Equipment, Track, Basketball Hoops
	Central Middle School	Baseball Field, Track, Basketball Hoops
Yale School District	Avoca Elementary School	Baseball Field, Playground Equipment, Basketball Hoops

RECREATION INVENTORY

The Recreation Inventory section of the plan provides information on the existing recreational lands and opportunities that exist for the residents within the community.

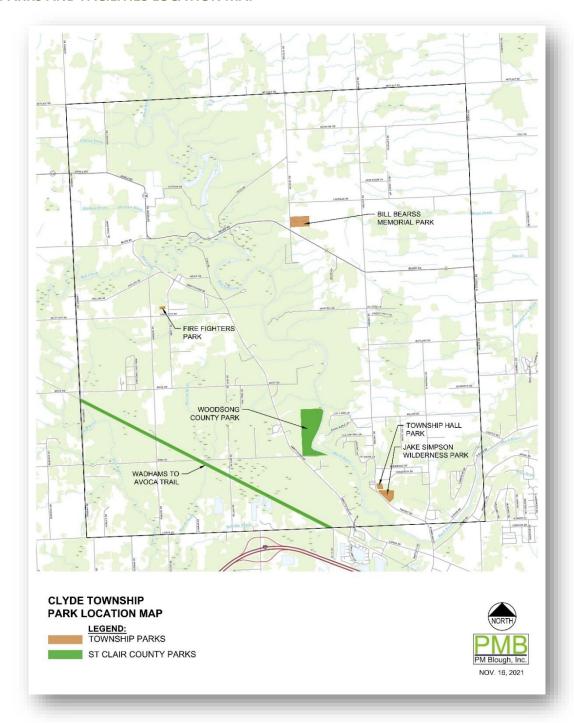
DESCRIPTION OF METHODS USED TO CONDUCT THE INVENTORY

The completion of the parks inventory was conducted in May of 2021 by members of the Parks and Recreation Committee and consultant Pam Blough, PLA, of PM Blough, Inc, the planning consultant. Each Park was reviewed for updated facilities and ADA accessibility, as well as for potential future improvements.

INVENTORY OF TOWNSHIP PARKS AND RECREATION FACILITIES

Clyde Township has four parks: Township Hall Park, Jake Simpson Wilderness Park, Fire Fighters Park and Bill Bearss Memorial Park. There is also an undeveloped property along the Black River that could be developed as parkland. A Location Map is provided below and a description of each park follows:

PARKS AND FACILITIES LOCATION MAP



TOWNSHIP HALL PARK - ONE ACRE

This 1-acre park is adjacent to the Clyde Township Hall and includes two tennis courts, as well as several pieces of play equipment. There is a picnic pavilion with tables and cooking grills. A paved access walk connects the parking area to the pavilion and courts. There are two temporary portable toilets onsite as well.



TOWNSHIP HALL PARK BOUNDARY MAP







JAKE SIMPSON WIDERNESS PARK - 17 ACRES

Jake Simpson Wilderness Park is located adjacent to Township Hall Park along Vincent Road. The 17-acre park features a large asphalt surface used for inline skating and basketball and two pickleball courts. There are three basketball hoops located at the edge of the surface. Other elements to the park include a swing set and picnic tables. There is no ADA accessible parking within the park.









FIRE FIGHTERS PARK - LESS THAN 1 ACRE

Fire Fighters Park is located behind Clyde Township Fire Hall No. 1. The small park includes a basketball court that also serves as an ice rink in the winter. There is a playground and swing set located close to the Fire Hall. Picnic tables are also located in the park. The Ruby Lions Hall is located adjacent to the park. Those grounds include a baseball field but is not a part of the park.









BILL BEARSS MEMORIAL PARK - 20 ACRES

Bill Bearss Memorial Park is Clyde Townships largest park at 20 acres. The historic Clyde Township Hall, built in 1879, is located within the park and is utilized for programs by the Clyde Township Historical Society, such as the Old Time Hoedown Festival and Ox Roast. The park has both full-sized and youth soccer fields, as well as two baseball diamonds. There are basketball hoops in the paved parking lot area. A playground and swing set are located between the parking area and the athletic fields. A picnic pavilion is located adjacent to the parking area with tables and grills. The park also includes a small storage shed and a concession stand.









ADA ACCESSILBITY ASSESSMENT OF EXISTING PARK FACILITIES

The Guidelines for the Development of Community Park, Recreation, Open Space and Greenway Plans prepared by the Michigan Department of Natural Resources Grant Management Division requires the completion of an Accessibility Assessment. This Plan includes the following areas directed to the identification and planning for ADA and Universal Accessibility.

ADA Park Review and Assessment

This assessment was completed in each park during the individual park tours and the information has been incorporated into the planning process.

Individual Park Inventory Sheets

A brief description of the accessibility of each park is included for public information in the above park inventory information.

ADA Accessibility Assessment

An ADA accessibility Assessment is included at the end of this section which summarizes the accessibility of the parks within the community based on the MDNR Accessibility Ranking System further discussed below.

Goals and Objectives:

The Township included future Goals and Objectives for improving ADA accessibility within the parks through renovation and future development projects. These are included in the Goals and Objectives Section.

Action Plan and Future Projects

The Township embraces the commitment to make the parks more accessible. As they renovate and improve the existing parks the facilities are being upgraded and made more accessible. New facilities are incorporating the principals of Universal Design from the initial design through construction. These projects are being accomplished as funding is available for park improvements.

MDNR ADA Accessibility Ranking System

The MDNR planning booklet provides a ranking system was updated in November of 2018 to the following to be utilized in evaluating public parks and open spaces. This ranking system is based on the following:

- 1= none of the site elements meet 2010 ADA Standards for Accessible Design
- 2= some of the site elements meet 2010 ADA Standards for Accessible Design
- 3= most of the site elements meet 2010 ADA Standards for Accessible Design
- 4= all of the site elements meet 2010 ADA Standards for Accessible Design
- 5= the facility meets the Principals of Universal Design

Appendix D. Barrier Free Accessibility Requirements for Parks, within the guideline's booklet, provides the following written comments regarding parks and accessibility.

"Recreational areas, facilities, and programs play an important role in the life of the community; therefore, it is essential that people with disabilities have an equal opportunity to enjoy these areas and any programs provided. Federal and state laws prohibit discrimination on the basis of disability, and these laws apply to parks and other recreation lands and programs controlled and operated by local units of government. The DNR has a strong commitment to barrier free recreational opportunities in our Department-managed programs and facilities. This commitment extends to those communities that receive recreation grants.

Under the state Utilization of Public Facilities by the Physically Limited Act (Public Act 1 of 1966, as amended) all facilities, including improved areas used for recreation, must meet the barrier free design requirements contained in the state construction code. Under this act, the administration and enforcement related to barrier free design requirements are vested in the local or state government agency responsible for issuing a building permit. If the project does not require a building permit, administration and enforcement of barrier free design requirements are vested in the Department of Licensing and Regulatory Affairs.

Any request for an exception to the barrier free design requirements of the state construction code must be submitted to the Barrier Free Design Board, within the Department of Licensing and Regulatory Affairs. (517-241-9328). The Barrier Free Design board has the responsibility to receive, review, and process requests for exceptions to barrier free design specifications; require appropriate equivalent alternatives when exceptions are granted; and receive, process, and make recommendations for barrier free design rules.

The Department of Justice published revised regulations for Titles II and III of the Americans with Disabilities Act of 1990 "ADA" in the Federal Register on September 15, 2010. These regulations adopted revised, enforceable accessibility standards called the 2010 ADA Standards for Accessible Design, "2010 Standards or Standards". The 2010 Standards set minimum requirements—both scoping and technical—for newly designed and constructed or altered state and local government facilities, public accommodations, and commercial facilities to be readily accessible to and usable by individuals with disabilities. The Federal Standards have precedence over State codes.

Adoption of the 2010 Standards also established a revised reference point for Title II entities (public entities-State or local government) that choose to make structural changes to existing facilities to meet their program accessibility requirements and it establishes a similar reference for Title III entities (places of public accommodation) undertaking readily achievable barrier removal.

Because the state construction code and 2010 Standard does not apply to many recreation facilities, it is essential that you also be aware of and understand the existing federal guidelines covering these types of facilities. On September 26, 2013 The Federal Architectural and Transportation Barriers Compliance Board (known as the Access Board)

issued updated guidelines, entitled the Accessibility Guidelines for Outdoor Developed Areas. These guidelines are enforceable under the Architectural Barriers Act (ABA) Standards for federal agencies on November 26, 2013. They should eventually be adopted as enforceable standards for Title II and III agencies, but until that occurs, the existing ADA Standards must be followed when the two conflict.

Included in the Outdoor Guidelines are technical provisions for the number and types of recreation facilities including camping facilities, picnic facilities, viewing areas, trails and beach access routes. While none of these guidelines has yet been adopted for Title II and Title III agencies, they represent the best information available on developing barrier free recreation facilities. Questions regarding 2010 ADA standards and the Accessibility Guidelines for Outdoor developed Areas should be directed to the Department of Justice ADA Technical Assistance, 800-514-0301 (voice) or 800-514-0383 (TTY)."

ADA Accessibility Review

An ADA accessibility review was conducted in each park. A summary of the findings is given below and rated based on the above MDNR standards.

Township Hall Park

Township Hall Park is an active recreation park that includes tennis courts, play equipment and a picnic shelter. The Park received a MDNR rating of 2=some of the site elements meet 2010 ADA Standards for Accessible Design. There is an accessible pathway from the parking to the pavilion and tennis court, but the play equipment is not accessible. Accessible parking directly associated with the park facilities are also deficient. Any improvements made at the park will be designed to meet the ADA Standards.

Jake Simpson Wilderness Park

Jake Simpson Wilderness Park is an active recreation park that includes some sport courts and a swing set. The Park received a MDNR rating of 1=none of the site elements meet 2010 ADA Standards for Accessible Design. There is not a paved parking lot and no accessible spaces. Thus, there are no accessible pathways to the remaining facilities. As improvements are made to this park, all of the facilities will be designed to meet the ADA Standards.

Fire Fighters Park

Fire Fighters Park is an active recreation park that includes a basketball court/ice skating rink along with some play equipment. The Park received a MDNR rating of 1=none of the site elements meet 2010 ADA Standards for Accessible Design. There is not a paved parking lot and no accessible spaces. Thus, there are no accessible pathways to the remaining facilities. As improvements are made to this park, all the new facilities will be designed to meet the ADA Standards.

Bill Bearss Memorial Park

Bill Bearss Memorial Park contains several sports fields, a picnic pavilion and playground areas. The Park received a MDNR rating of 2=some of the facilities meet 2010 ADA Standards for Accessible Design. There is access from the paved parking lot to the picnic pavilion. However, there are no accessible pathways to the play facilities, nor the athletic fields. Future improvements will be designed to meet the ADA standards for accessible design.

Black River Property

The Black River Property is Undeveloped. There have not been any improvements made to the property at this time. Future improvements will be designed to meet the ADA standards for accessible design.

NEARBY COMMUNITY PARKS

The residents of Clyde Township can enjoy the available facilities of several surrounding area communities.

Burtchville Township

Available facilities at the Burtchville Township Park on Lake Huron include baseball diamonds, picnic shelters, playground equipment, tennis courts, a roller blade area, basketball hoops, a skate park, restrooms, walking paths and a swimming beach.

Fort Gratiot Township

The Township has four parks: North River Road Park, Robert E Crawford Ball Fields, McIntyre Park, Keewahdin Road Beach and Fort Gratiot Pond. There are a variety of facilities available at these parks, including ballfields, basketball courts and playgrounds. Many of the parks offer river access and fishing opportunities.

Fort Gratiot Township Recreational Facilities

Facility	Amenities
North River Road Park (on the Black River)	1 Baseball Diamond, 2 Tennis Courts, Basketball Court, Picnic Tables, Portable Toilets, ADA Canoe/Kayak Launch, Boat Launch
Robert E Crawford Ball Fields	5 Little League Baseball Diamonds, 2 Adult Baseball Diamonds
McIntyre Park	River Access, fishing access, trails, dog park
Keewahdin Road Beach	Lake access, fishing access
Fort Gratiot Pond	Pond Access, fishing access, paved trails, picnic area, fishing dock

Kenockee Township

Kenockee Township has one 20-acre park adjacent to the Township Hall, which has 2 picnic pavilions, a sledding hill, 2 baseball diamonds and playground equipment.

Kimball Township

Kimball Township has two Township parks, Community Park No. 1 on Howard Road and Community Park No. 2 on Henry Road in Smiths Creek. The facilities and their major features are listed in the Table below.

Kimball Township Recreational Facilities

Facility	Amenities
Community Park No. 1	3 Little League Baseball Diamonds, Tennis Court, Concession Stand, 2 ADA Accessible Picnic Pavilions, Restrooms, Fishing Pond with 2 Docks and a Swimming Beach
Community Park No. 2	Picnic Pavilion, Ice Skating Rink

Port Huron Township

Port Huron has seven recreational facilities. The facilities and their major features are listed below.

Port Huron Township Recreational Facilities

Facility	Amenities
Lions Den	Picnic Area, 4 Fishing Platforms, Playground Equipment, Lion's Club Building
Water Street Park	Basketball Court, Horseshoe Pits, Playground Equipment, Picnic Pavilions, Boat Launch
Port Huron Township RV Campground	134 Campsites, Community Hall, Playground Equipment, Picnic Pavilion
Memorial Park on Beach Road	AYO Soccer Fields, Baseball Fields, Fenced Tot Park, 5 Picnic Pavilions, Playground Equipment, Restrooms, Fishing
W.P. Thompson Pond (40th Street Pond)	65-acre Pond, Fishing Piers, 6 Gazebos, Picnic Pavilion
Bakers Field Park	Boat Launch, Fishing, Trails, Picnic Areas
Hoover School Park	Playground Equipment, Pavilion & Picnic Area, Basketball Court

ST. CLAIR COUNTY PARKS

St. Clair County owns and operates nine public parks within the County. These parks include the following parks and additional information on the parks can be found on the St Clair County website including the St Clair County Community Recreation Plan.

St. Clair County Parks total 1,060.5 acres which are within eight parks as detailed below:

- Goodells County Park 405 acres
- Columbus County Park 411 acres
- Fort Gratiot County Park 30 acres
- Woodsong County Park 33 acres
- Fort Gratiot Light Station 5 acres
- Blue Water River Walk County Park 6.5 acres
- North Channel County Park 10 acres
- Wadhams to Avoca Trail 160 acres (12 miles long)

St Clair County Recreational Facilities

Park	Amenities
Woodsong County Park Clyde Township	Rustic Trails, Natural Areas, 2,800 Feet of Frontage on the Black River
Goodells County Park Wales Township	Community Center, Visitors Center, Farm Museum, Historic Village of 19th Century Buildings, Garden Center, Animal Barns for County Fair, Equestrian Area, Playgrounds, Splashpad Water Park, BMX Bicycle Track, Model Airfield, Derby Pit, Picnic Pavilions, Special Events Buildings
Fort Gratiot County Park Fort Gratiot Township	Lake Huron Beach, Picnic Pavilions, Playground, Walking Trails
Fort Gratiot Light Station City of Port Huron	1829 Lighthouse, Light Keepers' Dwellings, 1932 Coast Guard Station, Restored Hospital Building from Old Fort Gratiot
Columbus County Park Columbus Township	Park Lodge, Picnic Pavilion, Mountain Bike Trail, Hiking/Nature/ Skiing Trails, Sledding Hills, Equestrian Trail, 2 Miles of Frontage on the Belle River

Goodells County Park

Facilities at Goodells County Park are abundant and include the Visitors Center, two playgrounds, river and fishing access, trails, four picnic shelters, historic buildings, a BMX track, a butterfly garden, five special events buildings, equestrian facilities and the splash pad. The park is also a place where the community meets for many annual events.

Columbus County Park

Facilities at Columbus County Park include mountain biking trails, walking trials, horse trials, fishing access and permit only hunting. The Belle River runs through the park. In the winter, visitors enjoy winter sports such as sledding and cross-country skiing. The park

has a large visitors center with restrooms and meeting rooms, as well as an outdoor pavilion.

Fort Gratiot County Park

Fort Gratiot County Park features over 800 feet of shoreline along Lake Huron. The 30-acre park includes picnic areas, restrooms, a playground, and paved walking trails. The park is home to the 1971 Tunnel Explosion Memorial.

Woodsong County Park

Woodsong is a passive park with rustic trails that meander to the shoreline of the Black River. The park provides opportunities for hiking, biking, and fishing. A canoe and kayak launch provides access to the river.

Ft Gratiot Light Station

The Fort Gratiot Light Station is the oldest lighthouse in Michigan. The Port Huron Museum serves as a partner in leading tours of the site, programming, and reservations.

North Channel County Park

North Channel Park is undeveloped. The master plan for the park may include a swimming beach, a kayak launch, shoreline fishing, walking trails, pavilions, and a playground.

Wadhams to Avoca Trial

The Trail is over 12.4 miles long and contains 160 acres. At the South end of the trail in Kimball Township, over five miles of trial have been paved. Designed parking areas are located at the Wadhams Road, Imlay City Road, Lapeer Road and Avoca Road trailheads. The non-motorized trial is open to walkers, bicyclists, and equestrians.

Pine River Nature Center (Separate non-profit)

Located adjacent to Goodells County Park, the Pine River Nature Center sits on 111 acres with over 4800 feet of the Pine River meandering through it.

STATE OF MICHIGAN PARKS

The State of Michigan owns and operates the following facilities in the region:

State of Michigan Recreation Facilities

Facility	Location	Amenities	
W.C. Wetzel State Park	Lenox Township Macomb County	Model airplane landing strip, Hiking, Hunting, Pavilion at landing strip, Cross-country skiing, Picnic tables, Viewing area, Snowmobiling	
Algonac State Park	Clay & Cottrellville Townships St. Clair County	Boat launches, Hunting, Fishing, Nature trails, Snowmobiling, Hiking, Picnic shelters, Cross- country skiing, Camping, Playgrounds / tot lot	
Bald Mountain Recreation Area	Orion Township Oakland County	Cabins, Snowmobiling, Hunting, Picnic tables and shelters, Cross country skiing, Fishing, Playgrounds, Hiking / nature trails, Boat launch, Concessions, Target shooting / skeet, Swimming	
Lakeport State Park	Burtchville Township St. Clair County	Camping, Cabins, Interpretive program, Picnic tables and shelters, Playgrounds, Hiking trails, Concessions, Swimming, Fishing	
Lapeer State Game Area	Lapeer County	Hunting, Hiking	
Metamora-Hadley State Recreation Area	Lapeer County	Camping, Nature /Cross Country skiing trails, Picnic areas / shelters, Swimming	
Port Huron State Game Area	Clyde & Grant Townships St. Clair County	Hunting, Hiking, Fishing, Bird Watching	
St. Clair Flats Wildlife Area	Harsen's Island, Clay Township, St. Clair County	Hunting, Boating, Fishing, Nature walks / study	
St. John's Marsh Wildlife Area	Clay Township St. Clair County	Wildlife viewing, Hunting	

MICHIGAN NATURE ASSOICATION SANCTUARIES IN THE REGION

The Michigan Nature Association (MNA), a private non-profit organization, owns and maintains several nature preserves in St. Clair, Lapeer, Sanilac and Macomb Counties. These are listed in Table below.

Michigan Nature Association Sanctuaries in the Region

Preserve	County	Size
Wilcox - Warnes Memorial Nature Sanctuary	Macomb	44.8 acres
Myron & Isabel Zucker Memorial Nature Sanctuary	Lapeer	70 acres
Birch Creek Nature Sanctuary	Sanilac	28 acres
James and Alice Brennan Memorial Nature Sanctuary	St. Clair	118 acres
Alton T. McGraw Memorial Plant Preserve	St. Clair	4.2 acres
Stephen M. Polovich Memorial Plant Preserve	St. Clair	17.5 acres
Big Hand Road Plant Preserve	St. Clair	5.4 acres
Trillium Trail Nature Sanctuary	St. Clair	20.0 acres
Alice W. Moore Woods Nature Sanctuary	St. Clair	66.2 acres
Elmore P. and Irene Jasper Woods Nature Sanctuary	St. Clair	48.6 acres
St. Clair Lakeplain Forest Nature Sanctuary	St. Clair	69.0 acres
Red Wing Acres Nature Sanctuary	St. Clair	40.0 acres

The Michigan Chapter of the Nature Conservancy also has nature preserves throughout the State. Dickinson Island is the closest in proximity to Clyde Township. This 7.5-acre preserve is now owned by the State and is a part of the St. Clair Flats preserve area on Dickinson Island in Clay Township. The Thumb Land Conservancy has several nature preserves in St. Clair County; two are in Fort Gratiot Township. The Detroit Audubon Society has a 172-acre preserve in Kimball Township.

Quasi-Public Recreational Facilities

The Ruby Lion's Club, next to the Ruby Fire Station, has a softball diamond, a picnic pavilion and a public meeting room. Fort Trodd, in Section 33 of the Township, is a large private RV campground with swimming ponds and recreational facilities for campers only. It adjoins the Wadhams to Avoca Trail.

COMMUNITY SPECIAL EVENTS & RECREATIONAL PROGRAMS Please provide programming information if it exists.

STATUS REPORT FOR ALL GRANT ASSISTED PARKS AND RECREATION FACILITIES

Clyde Township has received two previous Michigan Department of Natural Resources grants. The most recent grant was given in 1991 for development Township Hall Park. The required Post Completion Self-Certification Reports are included in the Supporting Documentation section of the Plan.

BF89-580 Bill Bearss Memorial Park

Project Type: Development Appropriation Year: 1989 Grant Amount: \$18,097

Status: Closed

BF91-183 Township Hall Park

Project Type: Development Appropriation Year: 1991 Grant Amount: \$30,000

Status: **Closed**

DESCRIPTION OF PLANNING PROCESS

The Planning Process Section includes a description of the overall process that was completed for the development of the Community Recreation Plan. The Planning Process included an assessment of existing park lands, a tour of the properties, opportunities for the public to participate, formal adoption of the plan, and submittal of the plan to local agencies and the Michigan Department of Natural Resources.

SYSTEM PLANNING METHOD

A System Method of Planning was completed which focused on the Township's priorities, needs, level of service and community-wide interests in parks and recreation.

DESCRIPTION OF THE PUBLIC INPUT PROCESS

This section of the plan provides a written description of the processes used to encourage and gather public input for the development of the plan.

PARK TOUR, INVENTORY, AND ADA ASSESSMENT

An initial tour of each park facility within the community was completed by Township Parks and Recreation Committee and PMB staff to review and compare the previously completed park inventories and ADA assessments. Each of these areas of the document were updated and needs were documented for consideration within the planning process.

EARLY PUBLIC INPUT-PUBLIC ELECTRONIC SURVEY

An electronic public survey was developed utilizing SurveyMonkey. The survey was developed in August of 2021 and opened for public comment on September 12, 2021. The survey was advertised on the Township's website, via direct emails to stakeholders, and at various public functions. The Township Clerk also placed a public announcement in the local newspaper. The survey remained open during the entire planning process. The results of the survey were utilized in the updating of the Goals and Objectives as well as the Action Plan Sections. The results of the survey are included in the Supporting Documentation Section of this plan.

NOTICE OF 30-DAY PLAN REVIEW PERIOD		
A public notice was posted	, 2021, and published in	the on
, 2021 to announce the	e opportunity for public	review of the plan
document, the opportunity for public com	, ,	
the Plan on, 2022. The notice v	-	
and a public notice was placed in New		
Publication, and the minutes of the meeting	ng are included at the rea	ir of this document in
the Supporting Documentation.		
RESOLUTION OF ADOPTION BY TOWNSHI	P BOARD & FINAL PUBLIC	C HEARING
On, 2022 a Final Public Hearing	was held by the Towns	hip Board to receive
comments regarding the plan. Following	ng Final Public Hearing,	the Township Board
Adopted the Plan. Minutes of the Final Pub	olic Hearing, Adoption Res	solution, and Minutes
of the full meeting, including the public he	earing, are included belo	w. These documents
are included at the rear of this document i	n the Supporting Docume	entation.

GOALS AND OBJECTIVES

The Goals and Objectives section of the plan provides goals for the future of parks and recreation within the community. These goals have been written for Clyde Township based on public input for current and future recreational opportunities. Each goal is further defined by the Objectives that follow. The Action Program section of this plan determines proposed projects that help to meet these goals.

Goal No 1: To provide multi-generational recreational opportunities and facilities within the community as the Township is comprised of persons of all ages.

Objectives:

- a. To provide activities for each of the major age and activity groups.
- b. To provide for activities and experiences that can be enjoyed together with persons of multiple ages
- c. To allow for all persons of multiple generations, extended family groups, and large groups to universally enjoy the parks.

Goal No 2: To provide recreational facilities for persons of all abilities both mentally and physically.

Objectives:

- a. To develop new facilities that will expand recreational opportunities for all residents.
- b. To develop new facilities that will meet the Americans with Disabilities Act, (ADA).
- c. To develop new facilities that integrate ADA accommodations in such a way that they are seamlessly used by all residents within the community and to not cause separation of users based on abilities.
- d. As the Township improves each of the parks, the facilities will be designed with ADA and Universal accessibility in mind to continue to increase recreational opportunities for the residents and visitors to the Township.

Goal No. 3: To continue to support and encourage non-profit organizations to provide recreational programming and special events within the community. As the community is small and the financial resources are limited, the non-profit organizations provide recreational opportunities that Clyde Township could not offer without their support.

Objectives

a. The Township will continue, as funds allow, to assist the non-profit organizations through the development and maintenance of recreational facilities and programs.

Goal No. 4: The Township will retain all existing park lands for the use and enjoyment of residents.

Objectives

- a. The Township will not sell existing recreational lands or convert them to non-recreational use.
- b. The Township will continue to maintain, to the best of its ability, the existing park facilities.
- a. The Township will continue to make improvements to the parks based on the Community Recreation Plan.

Goal No. 6: To continue to provide, as much as possible, free use of the parks and facilities.

Objectives:

- a. Continue to allow for open use of the park lands and to not charge admission to the facilities.
- b. Minimally charge, as required to cover costs, for special events and athletic field maintenance to keep the facilities available for public use.

Goal No. 7: The Township has both older recreation areas, such as Jake Simpson Wilderness Park, Fire Fighters Park, as well as undeveloped properties such as the Black River Property, which need to be reimagined through the development of site master plans. Site master plans aid in sharing the vision with Township residents as well as potential funding sources. The process will include the development of new site master plans which include phased cost estimates.

Objectives:

- a. Create new master plans that incorporate ADA accessibility and Universal Access into the design and selection of construction materials.
- b. Create a new joint master plan for Jake Simpson Wilderness Park and Township Hall Park which provides active sports facilities, picnicking, a play area, and connecting pathways.
- c. Create an updated master plan for Bill Bearss Memorial Park creating connectivity between the parking, sports and play elements.
- d. Create a master plan for the Black River Property to provide for access to the river.
- Goal No. 8: Because the Black River is the only water course through the community, it has the opportunity to provide for public access to the water resource.

Objectives:

- a. To retain river frontage the existing parks park and provides for ADA access to the river.
- b. Expand riverfront access opportunities when possible along the Black River.
- Goal No. 9: To seek funding through state and local grant sources to assist in funding park capital improvements

Objectives:

a. Develop Park master plans and conceptual estimates, as well as other materials that assist in the preparation and submittal of grant application

b.	To seek of grants.	donations and	Township	funds to	assist with	matching fu	ınds for

ACTION PROGRAM

The Action Program states the proposed actions to be taken to carry out the Goals and Objectives of the Plan. The Action Program includes a discussion regarding land acquisition, programming, and facility development.

LAND ACQUISITION

Specific parcels of land for acquisition were not identified.

RECREATIONAL PROGRAMMING

Recreational programming has frequently been provided by non-profit organizations, volunteers and Clyde Township for athletic leagues and special events. The Township will continue to support these volunteer efforts as these groups have been highly effective and successful. Financial limitations will not allow the creation of a Parks and Recreation Department with a park director or programming staff.

FACILITY DEVELOPMENT

Facility development will be focused at this time on the existing Township owned properties. The projects have been ranked by High, Medium, and Low Priorities to provide an overall focus on higher priority planning efforts and projects. The breakout of the projects is included in the spreadsheet that follows and descriptions of the projects are also given.

Project Prioritization List Clyde Township Community Recreation Plan 2022-26

High Priority Projects

Township Hall Park - New ADA Accessible Play Area

Township Hall/Jake Simpson Wilderness Park - Combined Park Master Plan

Jake Simpson Wilderness Park - Additional Pickleball Courts

Bill Bearss Memorial Park - Concrete around Grills for ADA Access

Jake Simpson Wilderness Park - Paved ADA Parking Spaces

Bill Bearss Memorial Park - Paved ADA Parking Spaces

Bill Bearss Memorial Park- ADA Accessibility to Picnic Shelter

Fire Fighters Park - New ADA Accessible Play Equipment

Township Hall Park - Accessible Grills at Picnic Pavilion

Medium Priority Projects

Fire Fighters Park - Paved ADA Parking Spaces

Fire Fighters Park - Accessible Paths Connecting Park Elements

Bill Bearss Memorial Park - New Park Master Plan

Bill Bearss Memorial Park - Dog Park

Bill Bearss Memorial Park - Accessible Paths Connecting Park Elements

Jake Simpson Wilderness Park - New ADA Accessible Pay Area

Low Priority Projects

River Access at Black River Property

Jake Simpson Wilderness Park - New Accessible Picnic Pavilion

Project Descriptions

The proposed projects are as follows:

HIGH PRIORITY PROJECTS

Township Hall Park-ADA Accessible Play Area

The existing play equipment at Township Hall Park is several decades old and is in need of replacement to meet current codes and play activities. The new play area will be consolidated to provide for a new play structure and activities, connecting sidewalk, and safety surfacing. The play area will also be designed and constructed to meet current ADA accessibility requirements, and Universal Accessible as allowed.

Township Hall Park and Jake Simpson Wilderness Park Master Plan

Develop a new park master plan that incorporates both park properties into a larger unified park as the two parks are adjacent and visible to each other. The new master plan will provide for connectivity of facilities with walkways and a balance of facilities that provide for both parks. Development ideas include a new play area (s), connecting walking paths, shared parking, additional pickleball courts, and other desired features. The new master plan will become the basis for future development and grant writing for funding.

Jake Simpson Wilderness Park-Additional Pickleball Courts

The community use of the existing pickleball courts remains high and the community continues to discuss the desire for additional courts. There is available parkland within the park to allow for the new courts. The location will be determined as part of the master planning process.

Bill Bearss Memorial Park and Township Hall Park ADA Accessible Concrete at Grills

The existing grills at the pavilion are located within the lawn area and do not provide ADA access for the use of the grills. Concrete surfaces connecting to the pavilion will be added to increase the accessibility of the existing grills.

Jake Simpson Wilderness Park and Bill Bearss Memorial Park ADA Accessible Parking

Provide designated ADA parking within the parking lots with paved surfaces, required striping and signage to provide for greater ADA accessibility within the parks.

Bill Bearss Memorial Park ADA Access to Picnic Pavilion

Provide an ADA connecting walkway from the parking area to the picinic shelter to provide for ADA accessibility to the structure.

Firefighters Park ADA Accessible Play Area

As the existing equipment is not ADA accessible and is older, the play area will be revitalized with ADA accessible play equipment, connecting walkway, and safety surfacing to increase accessibility for both children and adults.

MEDIUM PRIORITY PROJECTS

Fire Fighters Park-Paved Parking with ADA Parking Spaces

Provide paved ADA parking spaces with striping and signage to improve overall accessibility to the park.

Bill Bearss Memorial Park-Master Plan

Update the master plan of the park to review the current and future needs for the number and type of fields, the potential for a dog park, and improve ADA accessibility with connecting paved walkways, review play area, and other site amenities.

Bill Bearss Memorial Park-Dog Park

Identify and location and construct a new dog park within the park. Include ADA accessibility to and within the dog area to allow for all residents to bring dogs and allow them to play and exercise.

Bill Bearss Memorial Park-Connecting Pathways

Construct connecting pathways between the parking, pavilions, concession, fields, play areas, and other amenities to provide for ADA accessibility and the ability to use the walkways for exercise.

Jake Simpson Wilderness Park- Play Area

Within the master plan process review the play areas of both Jake Simpson and the Township Hall Park regarding the size, type, and quantity of play area desired. Potentially combine the play areas, or develop them to each be unique. New play areas will include ADA accessible play, surfacing, and walkways.

LOW PRIORITY PROJECTS

Black River Property River Access

Develop the riverfront property to provide for vehicle access and parking, as well as facilities to access the river.

Jake Simpson Wilderness Park Picnic Pavilion

Construct a new picnic pavilion in Jake Simpson Park to provide for drop-in and special event picnics.

SUPPORTING DOCUMENTATION

MDNR Grant Project Post Completion Forms

The following supporting documentation will be added to the plan at final completion after adoption.

Early Input/Survey Results
Public Notice of Draft Plan for 30 Days of Public Comment
Public Notice of Public Hearing
Minutes from the Public Hearing
Full Minutes from the Township Board Meeting with Resolution of Adoption
Resolution of Adoption
Transmittal Letters to the St Clair County and Southeast Michigan Council of
Governments
Completion of Required MDNR Checklist of Materials